

Signing Schedule

EVENT:	Radio 1 Big Weekend	Advance Wa	arming S	Signs_
Location:	Burton Constable	AWS	_	0
Event Dates:	27th May-28th May	Sign Size	<u>Plate</u>	<u>Signs</u>
Advanced Warning Date:		1050 x 450	Yellow	0
Sign Install Period:	25-05-17	1050 x 750	Yellow	71
Sign Removal Period:	19-05-17	1200 x 1200	Yellow	0
Name DQ 28-Mar	<u>KEY</u>	1800 x 1200	Yellow	0
SEP Limited		2400 x 1200	Yellow	0
High Moor Yard	Fixings	1050 x 450	White	0
High Moor Road	Q Fit Quick Fit High Leg Frame	1050 x 750	White	0
Boroughbridge,	Frame Clip In Frame	1200 x 1200	White	0
North Yorkshire	L/P Lamp post	400x 400	White	0
YO51 9DZ	M/P Metal Post	600 x 600	White	0
	Clip Post Clips 'D'	750 x 1050	White	0
01423 326622	L/C Lamp Column	Price Board		0
01423 324006	ADS Advanced Directional Sign	Top Board		0
il <u>info@sepevents.co.uk</u>		Total Signs		71

All signs will be manufactured in accordance to Chapter Eight (2009) Second Edition guidelines. They will be manufactured in either aluminium, Dibond or Zintec plate, class II reflectivity, or class I where stipulated. Vinyl will be black on yellow, with a minimum x-height of 75mm.

Signs will be erected in accordance with the New Roads and Street Works Act 1991. Suitably qualified operatives will place out the signs on the dates stipulated. Wherever possible, signs will be pole-mounted; otherwise they will be free-standing in angle-iron frame or quick fit frame. Sandbags will be used where appropriate to prevent any sign movement. Regular checks will also be conducted on all signs both leading up to and during the event. Signs will be checked every 24 hours in the lead up to the event and then at regular intervals during the operational show times

All signs will be removed or collected within 48 hours of the end of the event. The signing contractor will, where necessary, make good any damage caused to any street furniture through the erection of their signs.



Map & Ref Point	Route	Sign Size	Fixing	X Height	Sign	Location	L/A	Ref	Map & Ref Point	Route	s Sign	Size Fixi	ing XH	lieght Sign	Location	n	UA	Re
Мар 1	ксом	1050 x 750 Y	Q-Fit	100	Public Public Use Park & Ride	A63 Eb post junction with Priory way	HCC	1	Мар 1	KCOM	1050 x 750 Y	Q-Fit	100	Radio I's Big Weekend Public Public Use Park & Ride	A1166 NB prior to roundabout with A1105	НСС	7	
Map 1	KCOM	1050 x 750 Y	ADS	100	Public Public Use Park & Ride	A64 Eb prior to sliproad with Roundabout with A1166	НСС	2	Map 1	KCOM	1050 x 750 Y	Q-Fit	100	Public Public Public Public Reference Pu	A1105 Eb prior to roundabout with B1231	нсс	8	
Мар 1	ксом	1050 x 750 Y	ADS	100	Public Park & Ride	A63 EB prior to roundabout with A1166	нсс	3	Map 1	КСОМ	1050 x 750 Y	Q-Fit	100	Public Public Support Research Public Research Public Research Res	A1105 Eb prior to junction with Walton St		9	
Мар 1	ксом	1050 x 750 Y	Q-Fit	100	Public Public Public Public Park & Ride	A1166 NB prior to roundabout with Witty St	нсс	4	Map 1	ксом	1050 x 750 Y	Q-Fit	100	Radio 1's Big Weekend Public Public Use Park & Ride	Walton st EB prior to junction with KCOM Carpark	НСС	10	
Мар 1	ксом	1050 x 750 Y	ADS	100	Public Public Park & Ride	A1166 NB prior to roundabout with Liverpool St	HCC	5	Map 2	KCOM	1050 x 750 Y	Q-Fit	100	Public Public Use Park & Ride	A1079 EB prior to roundabout with Beverly Rd	LEKIC	11	
Мар 1	ксом	1050 x 750 Y	Q-Fit	100	Radio 1's Big Weekend Public Dublic Use Park & Ride	A1166 WB prior to roundabout with Hessle Rd	НСС	6	Map 2	ксом	1050 x 750 Y	Q-Fit	100	Public Public Use Park & Ride	A1079 EB prior to junction with Sutton Rd		12	



Map & Ref Point	Route	Sign Size	Fixing	X Height	Sign	Location	L/A	Ref	Map & Ref Point	Route	s Sign	Size Fix	ing ×H	lieght Sign	Location		L/A	R
Map 2	KCOM	1050 x 750 Y	Q-Fit	100	Public Public Park & Ride	A1075 Sb prior to junction with B1233	нсс	13	Map 2	KCOM	1050 x 750 Y	Q-Fit	100	Public Public Use Park & Ride	Chanterlands Ave Sb prior to junctionw with Spring Bank West	HCC	19	
Map 2	ксом	1050 x 750 Y	ADS	100	Public Public Public Radio 1 Big Weekend	A1033 SB prior to roundabout with A1164	НСС	14	Map 2	KCOM	1050 x 750 Y	Q-Fit	100	Public Public Support Research Public Research Research Public Research Res	Spring Bank West Wb prior to junction with Walton St	HCC	20	
Map 2	ксом	1050 x 750 Y	ADS	100	Public Public Use Park & Ride	A1165 WB prior to roundabout with Bank Side	нсс	15	Map 2	KCOM	1050 x 750 Y	Q-Fit	100	Public Public Public Public Radio 1's Big Weekend	Walton St SBn prior to junction with KCOM carpark	НСС	21	
Map 2	ксом	1050 x 750 Y	Q-Fit	100	Public Public Use Park & Ride	A1165 WB prior to junction with B1233	нсс	16	Мар 3	Leconfi eld Contin gency	1050 x 750 Y	ADS	100	Radio 1's Big Weekend Public Public Use Park & Ride	ContingencyA6 3 Eb Prior to junction with Mytongate	HCC	22	
Map 2	ксом	1050 x 750 Y	Q-Fit	100	Public Public Public Public Radio 1's Big Weekend	B1233 WB prior to junction with Chanterlands Ave	HCC	17	Мар 3	Leconfi eld Contin gency	1050 x 750 Y	ADS	100	Public Public Use Park & Ride	Contingency: Mytongate NB prior to junction with A1079	HCC	23	
Map 2	KCOM	1050 x 750 Y	Q-Fit	100	Public Park & Ride	Chanterlands Ave WB prior to roundabout with Bricknell Ave	нсс	18	Мар 3	Leconfi eld Contin gency	1050 x 750 Y	ADS	100	Public Pu	Contingecny: A1079 Nb Prior to Junction with Osborne Street	HCC	24	



Map & Ref Point	Route	Sign Size	Fixing	X Height	Sign	Location	L/A	Ref	Map & Ref Point	Route	: Sign:	Size Fixi	ng XH	ieght Sign	Location		UA	R
Мар 3	Leconfi eld Contin gency	1050 x 750 Y	ADS	100	Radio 1's Big Weekend Public Public Use Park & Ride	Contingency: A1079 NB Prior to junction with A1105	HCC	25	Map 4	Leconfi eld Contin gency	1050 x 750 Y	ADS	100	Public Public Public Public Reference Area & Ride	Contingency: A1079 NB Prior to junction with A1174	ERYC C	31	
Мар 3	Leconfi eld Contin gency	1050 x 750 Y	ADS	100	Public Public Use Park & Ride	Contingency: A1079 NB Prior to junction with A165	нсс	26	Map 4	Leconfi eld Contin gency	1050 x 750 Y	Q-Fit	100	Public Public Use Park & Ride	Contingency: A1174 NB prior to junction with Hull Rd	ERYC C	32	
Мар 3	Leconfi eld Contin gency	1050 x 750 Y	Q-Fit	100	Public Public Use Park & Ride	Contingency: A1079 NB Prior to junction with Queens Rd	нсс	27	Map 4	Leconfi eld Contin gency	1050 x 750 Y	ADS	100	Public Use Park & Ride	Contingecny: A1174 NB prior to roundabout with A1174	ERYC C	33	
Мар 3	Leconfi eld Contin gency	1050 x 750 Y	ADS	100	Public Public Use Park & Ride	Contingency: A1079 NB Prior to junction with A1165	нсс	28	Map 5	Leconfi eld	1050 x 750 Y	Q-Fit	100	Public Public Use Park & Ride	A165 NB Post junction with Mulberry lane	ERYC C	34	
Map 4	Leconfi eld Contin gency	1050 x 750 Y	Q-Fit	100	Public Use Park & Ride	Contingency: A1079 NB Prior to junction with Sultan Rd	нсс	29	Map 5	Leconfi eld	1050 x 750 Y	Q-Fit	100	Public Public Use Park & Ride	A165 NB post junction with Main street	ERYC C	35	
Map 4	Leconfi eld Contin gency	1050 x 750 Y	L/C	100	Public Public Use Park & Ride	Contingency: A1079 NB Prior to junction with Hall Rd	нсс	30	Map 5	Leconfi eld	1050 x 750 Y	ADS	100	Public - C	A165 NB prior to junction with A1035	ERYC C	36	



Map & Ref Point	Route	Sign Size	Fixing	X Height	Sign	Location	L/A	Ref	F	Map & Ref Point	Route	Sign :	Size Fixi	ng XH	ieght Sign	Location		L/A	R
Map 5	Leconfi eld	1050 x 750 Y	Q-Fit	100	Public Public Use Park & Ride	A1035 Wb priro to junction with Main Street	ERYC C	37	N	Map 5	Leconfi eld	1050 x 750 Y	Q-Fit	100	Public Public Public Public Radio Ya Big Weekend	A164 NB prior to junction with Dray Drive	ERYC C	43	
Map 5	Leconfi eld	1050 x 750 Y	ADS	100	Public Public Public Radio 1 Big Weekend	A1035 WB prior to roundabout with A1174	ERYC C	38	N	Map 5	Leconfi eld	1050 x 750 Y	Q-Fit	100	Radio 1's Big Weekend Public P Use Park & Ride	A164 NB prior to junction with Grange Rd	ERYC C	44	
Map 5	Leconfi eld	1050 x 750 Y	ADS	100	Public Public Public Representation	A1035 Wb priro to roundabout with A164	ERYC C	39	N	Map 5	Leconfi eld	1050 x 750 Y	Q-Fit	100	Public Park & Ride	Grange rd EB prior to junction with Event Entrance	ERYC C	45	
Map 5	Leconfi eld	1050 x 750 Y	ADS	100	Public Public Park & Ride	B1248 SB prior to with roundabout with A1035	ERYC C	40	N	Map 6	Parago n Contin gency	1050 x 750 Y	ADS	100	Radio 1's Big Weekend Use City Centre Parking & Paragon Interchange Shuttle Bus	A63 EB prior to sliproad with Mytongate	НСС	46	
Map 5	Leconfi eld	1050 x 750 Y	ADS	100	Public Public Park & Ride	A1035 EB prior to roundabout with A1035	ERYC C	41	N	Map 6	Parago n Contin gency	1050 x 750 Y	ADS	100	Radio 1's Big Weekend Use City Centre Parking & Paragon Interchange Shuttle Bus	A63 Eb Prior to junction with Mytongate	НСС	47	
Map 5	Leconfi eld	1050 x 750 Y	ADS	100	Public Pus Fark & Ride	A1035 EB prior to roundabout with A164	ERYC C	42	N	Map 7	Groveh ill Rd	1050 x 750 Y	ADS	100	Pick up and — Drop Off	A1035 WB prior roundabout with A1174	ERYC C	48	



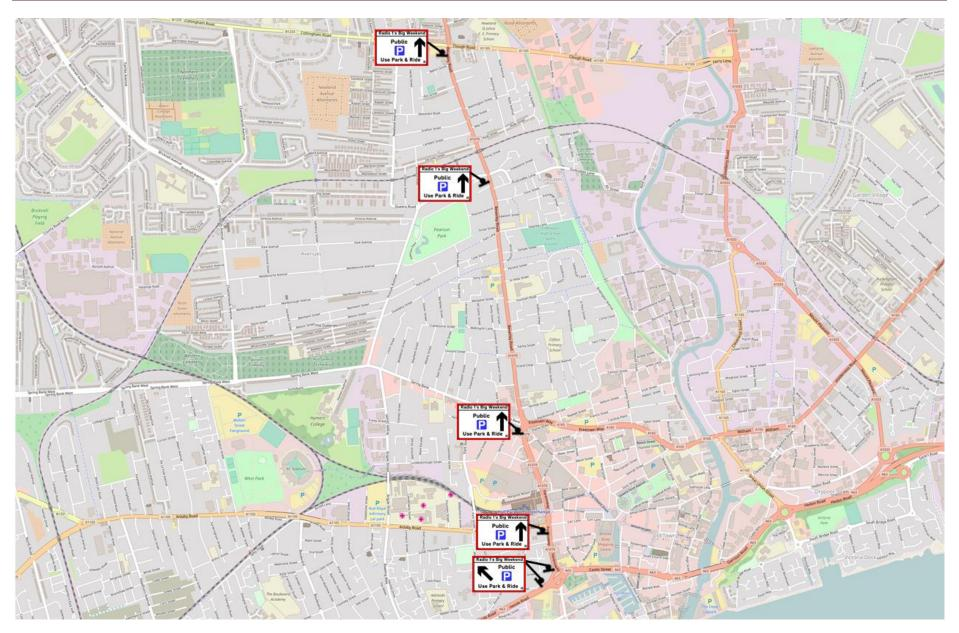
Map & Ref Point	Route	Sign Size	Fixing	X Height	Sign	Location	L/A	Ref	Map & Ref Point	Route	e Sign:	Size Fixi	ng XH	lieght Sign	Locatio	n	L/A	R
Мар 7	Groveh ill Rd	1050 x 750 Y	ADS	100	Pick up and Drop Off	A1035 SB prior roundabout with A1174	ERYC C	49	Map 8	No Park	1050 x 750 Y	Q-Fit	100	Radio 1's Big Weekend No Parking at Venue Use Park & Ride	Long lane WB prior to junction with B1238	ERYC C	55	
Map 7	Groveh ill Rd	1050 x 750 Y	ADS	100	Pick up and Drop Off	B1320 EB prior roundabout with A1174	ERYC C	50	Map 8	No Park	1050 x 750 Y	Q-Fit	100	Radio 1's Big Weekend No Parking at Venue Use Park & Ride	B1238 Wb prior		56	
Map 7	Groveh ill Rd	1050 x 750 Y	Q-Fit	100	Pick up and Drop Off	A1174 SB prior to junction with Belpin Rd	ERYC C	51	Map 8	No Park	1050 x 750 Y	Q-Fit	100	Radio 1's Big Weekend No Parking at Venue Use Park & Ride	A165 Sb post	ERYC C	57	
Мар 7	Groveh ill Rd	1050 x 750 Y	Q-Fit	100	Pick up and Drop Off	A1174 SB prior to junction with Grovehill Rd	ERYC C	52	Map 8	No Park	1050 x 750 Y	Q-Fit	100	Radio 1's Big Weekend No Parking at Venue Use Park & Ride	A165 SB prior	ERYC C	58	
Мар 7	Groveh ill Rd	1050 x 750 Y	Q-Fit	100	Pick up and Drop Off	Grovehill Rd EB prior to junction with Car Park	ERYC C	53	Map 8	No Park	1050 x 750 Y	ADS	100	Radio 1's Big Weekend No Parking at Venue Use Park & Ride	A165 SB prior	ERYC C	59	
Map 8	No Park	1050 x 750 Y	Q-Fit	100	Radio 1's Big Weekend No Parking at Venue Use Park & Ride	B1238 WB prior to Junction with Pasture Lane	ERYC C	54	Map 8	No Park	1050 x 750 Y	ADS	100	Radio 1's Big Weekend No Parking at Venue Use Park & Ride	A165 SB prior		60	

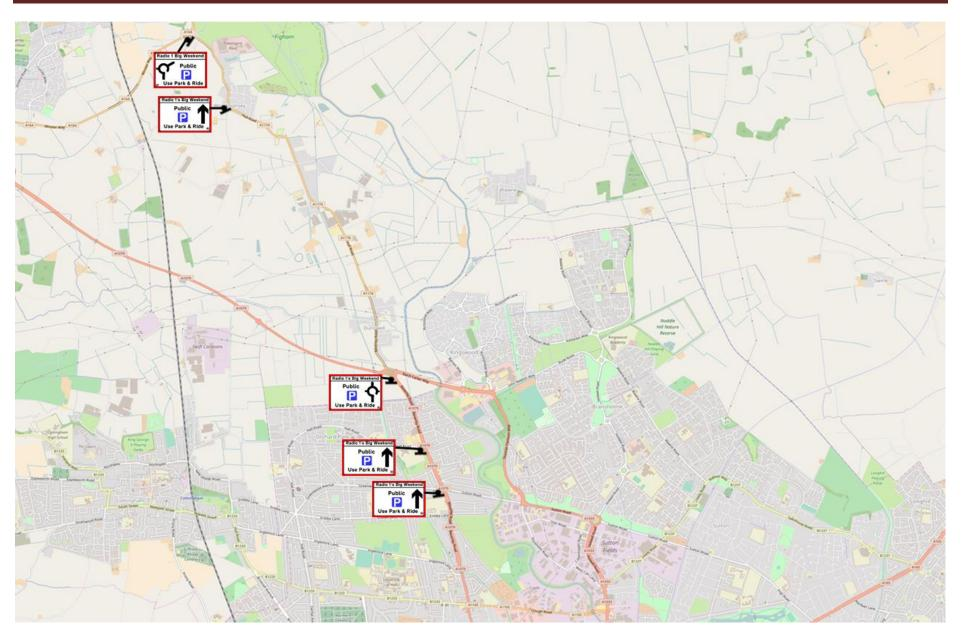


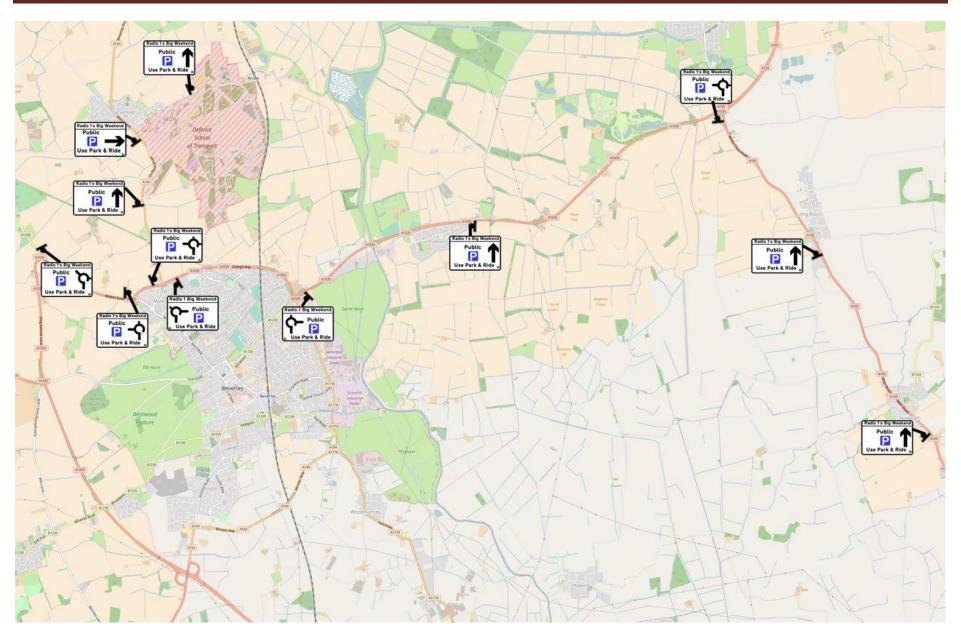
							_		100										
Map & Ref Point	Route	Sign Size	Fixing	X Height	Sign	Location	L/A	Ref		Map & Ref Point	Rout	e Sign	Size Fixi	ing XH	lieght Sign	Location	9	L/A	R
Map 8	No Park	1050 x 750 Y	Q-Fit	100	Radio 1's Big Weekend No Parking at Venue Use Park & Ride	B1238 WB prior to roundabout with A165	НСС	61		Map 8	No Park	1050 x 750 Y	ADS	100	Radio 1's Big Weeken No Parking at Venue Use Park & Ride	A1079 EB prior	НСС	67	
Map 8	No Park	1050 x 750 Y	Q-Fit	100	Radio 1's Big Weekend No Parking at Venue Use Park & Ride	A165 NB prior to roundabout with B1238	нсс	62		Map 8	No Park	1050 x 750 Y	ADS	100	Radio 1's Big Weekens No Parking at Venue Use Park & Ride	A1033 SB prior	нсс	68	
Map 8	No Park	1050 x 750 Y	Q-Fit	100	Radio 1's Big Weekend No Parking at Venue Use Park & Ride	B1240 NB prior to junction with B1239	ERYC C	63		Map 8	No Park	1050 x 750 Y	Q-Fit	100	Radio 1's Big Weeken No Parking at Venue Use Park & Ride	A63 Eb prior to	нсс	69	
Map 8	No Park	1050 x 750 Y	ADS	100	Radio 1's Big Weekend No Parking at Venue Use Park & Ride	B1239 NB prior to junction with B1238	HCC	64		Map 8	No Park	1050 x 750 Y	Q-Fit	100	Radio 1's Big Weeken No Parking at Venue Use Park & Ride	A1033 Eb prior	нсс	70	
Map 8	No Park	1050 x 750 Y	ADS	100	Radio 1's Big Weekend No Parking at Venue Use Park & Ride	A63 Eb Post junction with Priory way	HCC	65		Map 8	No Park	1050 x 750 Y	Q-Fit	100	Radio 1's Big Weeken No Parking at Venue Use Park & Ride	A1033 Eb prior to junction with	ERYC C	71	
Мар 8	No Park	1050 x 750 Y	ADS	100	Radio 1's Big Weekend No Parking at Venue Use Park & Ride	A63 EB prior to sliproad with A1166	HCC	66										72	



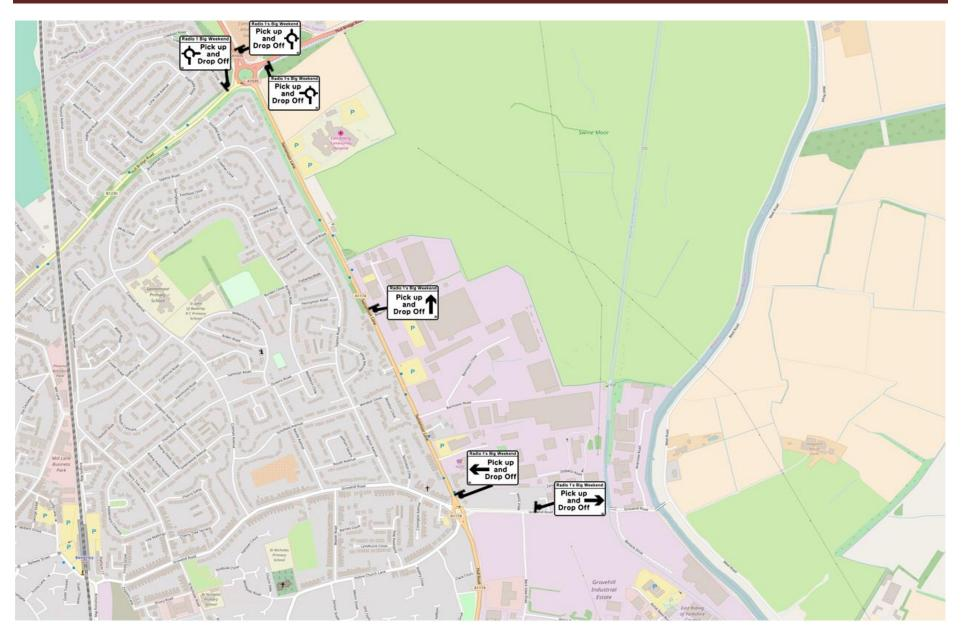














Signing Schedule

EVENT:	Radio 1 Big Weekend	Advance Wa	arming S	Signs
Location:	Burton Constable	AWS	-	8
Event Dates:	27th May-28th May	Sign Size	<u>Plate</u>	<u>Signs</u>
Advanced Warning Date:		1050 x 450	Yellow	0
Sign Install Period:	25-05-17	1050 x 750	Yellow	29
Sign Removal Period:	19-05-17	1200 x 1200	Yellow	8
Name TH 20-Feb	<u>KEY</u>	1800 x 1200	Yellow	0
SEP Limited		2400 x 1200	Yellow	0
High Moor Yard	Fixings	1050 x 450	White	0
High Moor Road	Q Fit Quick Fit High Leg Frame	1050 x 750	White	0
Boroughbridge,	Fram∈Clip In Frame	1200 x 1200	White	0
North Yorkshire	L/P Lamp post	400x 400	White	0
YO51 9DZ	M/P Metal Post	600 x 600	White	0
	Clip Post Clips 'D'	750 x 1050	White	0
01423 326622	L/C Lamp Column	Price Board		0
01423 324006	ADS Advanced Directional Sign	Top Board		0
il <u>info@sepevents.co.uk</u>		Total Signs	i	37

All signs will be manufactured in accordance to Chapter Eight (2009) Second Edition guidelines. They will be manufactured in either aluminium, Dibond or Zintec plate, class II reflectivity, or class I where stipulated. Vinyl will be black on yellow, with a minimum x-height of 75mm.

Signs will be erected in accordance with the New Roads and Street Works Act 1991. Suitably qualified operatives will place out the signs on the dates stipulated. Wherever possible, signs will be pole-mounted; otherwise they will be free-standing in angle-iron frame or quick fit frame. Sandbags will be used where appropriate to prevent any sign movement. Regular checks will also be conducted on all signs both leading up to and during the event. Signs will be checked every 24 hours in the lead up to the event and then at regular intervals during the operational show times

All signs will be removed or collected within 48 hours of the end of the event. The signing contractor will, where necessary, make good any damage caused to any street furniture through the erection of their signs.



							_	No.	7										
Map & Ref Point	Route	Sign Size	Fixing	X Height	Sign	Location	LIA	Ref		Map & Ref Point	Route	s Sign:	Size Fixi	ng XH	lieght Sign	Location	9	L/A	Re
Мар 1	AWS	1200 x 1200 Y	Q-Fit	75	Advance Warning This Road will be CLOSED HERE 27th & 28th May	A165 NB at junction with Longdales Ln	ERYC C	1		Мар 1	AWS	1200 x 1200 Y	Q-Fit	75	Advance Warning This Road will be CLOSED HERE 27th & 28th May	Start of B1238 from Unnamed Rd	ERYC C	7	
Мар 1	AWS	1200 x 1200 Y	Q-Fit	75	Advance Warning This Road will be CLOSED HERE 27th & 28th May	A165 NB after junction with Longdales Ln	ERYC C	2		Map 1	AWS	1200 x 1200 Y	Q-Fit	75	Advance Warning This Road will be CLOSED HERE 27th & 28th May #	Start of B1238 from Unnamed Rd	ERYC C	8	
Мар 1	AWS	1200 x 1200 Y	Q-Fit	75	Advance Warning This Road will be CLOSED HERE 27th & 28th May	A165 SB at junction with B1243	ERYC C	3		Map 1	Produc tion	1050 x 750 Y	Q-Fit	75	Production	A165 NB prior to junction with Mulberry Ln	ERYC C	9	
Мар 1	AWS	1200 x 1200 Y	Q-Fit	75	Advance Warning This Road will be CLOSED HERE 27th & 28th May	A165 SB after junction with B1243	ERYC C	4		Map 1	Produc tion	1050 x 750 Y	Q-Fit	75	Production	A165 SB prior to junction with Mulberry Ln	ERYC C	10	
Мар 1	AWS	1200 x 1200 Y	Q-Fit	75	Advance Warning This Road will be CLOSED HERE 27th & 28th May	Preston Rd NB prior to junction with B1238	ERYC C	5		Map 1	Produc tion	1050 x 750 Y	Q-Fit	75	Radio 1 s Big Weekend Production	Mulberry Ln EB pri to junction with lambwath Ln	ERYC C	11	
Мар 1	AWS	1200 x 1200 Y	Q-Fit	75	Advance Warning This Road will be CLOSED HERE 27th & 28th May	B1240 After junction with Letley Rd	ERYC C	6		Map 1	Produc tion	1050 x 750 Y	Q-Fit	75	Production	Lambwath Ln SB Prior to junction with Burton Constable Rd	ERYC C	12	



Map & Ref Point	Route	Sign Size	Fixing	X Height	Sign	Location	L/A	Ref	Map & Ref Point	Route	s Sign	Size Fix	ing X H	lieght Sign	Location		L/A	R
Map 1	Produc tion	1050 x 750 Y	Q-Fit	75	Production A Production B & C	Burton Constable Rd SB prior to junction with unnamed Rd	ERYC C	13	Мар 1	Produc tion	1050 x 750 Y	Q-Fit	100	Radio 1 s Big Weekend Exit	Burton Constable Rd SB prior to junction with Engine Lane	ERYC C	19	
Map 1	Produc tion	1050 x 750 Y	Q-Fit	75	Production A	Unnamed Rd WB prior to junction with event entrance A	ERYC C	14	Map 1	Produc tion	1050 x 750 Y	Q-Fit	100	Exit —	Burton Constable Rd SB prior to junction with Pasture Ln	ERYC C	20	
Map 1	Produc tion	1050 x 750 Y	Q-Fit	75	Exit	Unnamed Rd EB prior to junction with Burton Constable Rd	ERYC C	15	Мар 1	Produc tion	1050 x 750 Y	Q-Fit	100	No Production Access	Crab tree lane post junction with A165	ERYC C	21	
Map 1	Produc tion	1050 x 750 Y	Q-Fit	75	Production B Production C	Burton Constable Rd SB prior to junction with event entrance B	ERYC C	16	Мар 1	Produc tion	1050 x 750 Y	Q-Fit	100	No Production Access	Thirtleby Lane post junction with A165	ERYC C	22	
Map 1	Produc tion	1050 x 750 Y	Q-Fit	100	Production C Exit	Burton Constable Rd SB prior to junction with event entrance C	ERYC C	17	Map 1	Produc tion	1050 x 750 Y	Q-Fit	100	No Production Access	Longdales Lane post junction with A165	ERYC C	23	
Map 1	Produc tion	1050 x 750 Y	Q-Fit	100	Exit —	opposite event entrance C	ERYC C	18	Map 1	Produc tion	1050 x 750 Y	Q-Fit	100	Production	A165 NB prior to roundabout with B1238	ERYC C	24	



Map & Ref Point	Route	Sign Size	Fixing	X Height	Sign	Location	L/A	Ref	Map & Ref Point	Route	: Sign	Size Fix	ing X H	lieght Sign	Location		L/A	R
Map 1	Produc tion	1050 x 750 Y	Q-Fit	100	Production	A165 NB post roundabout with B1238	ERYC C	25	Map 2		1050 x 750 Y	Q-Fit	100	Radio 1's Big Weekend Parking limited to 1 hour, no return within 1 hour	Burton Constable Rd Sb Prior to Event Entrance	ERYC C	31	
Map 2		1050 x 750 Y	Q-Fit	100	Radio 1's Big Weekend Parking limited to 1 hour, no return within 1 hour	B1238 NB Prior to Sproatley village Centre	ERYC C	26	Map 2	Clearw ay		Q-Fit	100	Radio 1's Big Weekend No Stopping 27th & 28th May	x150	ERYC C	32	
Map 2		1050 x 750 Y	Q-Fit	100	Radio 1's Big Weekend Parking limited to 1 hour, no return within 1 hour	B1238 WB Prior to Sproatley village Centre	ERYC C	27	Map 3/4	Internal		Q-Fit	100		x10	ERYC C	33	
Map 2		1050 x 750 Y	Q-Fit	100	Radio 1's Big Weekend Parking Limited to 1 hour, no return within 1 hour	Park Rd SB	ERYC C	28	Мар 3/4	Internal		Q-Fit	100	ONE WAY	x27	ERYC C	34	
Map 2		1050 x 750 Y	Q-Fit	100	Radio 1's Big Weekend Parking Limited to 1 hour, no return within 1 hour	Burton	ERYC C	29	Map 5	Internal		Q-Fit	100	Max speed 30	x32	ERYC C	35	
Map 2		1050 x 750 Y	Q-Fit	100	Radio 1's Big Weekend Parking limited to 1 hour. no return within 1 hour	Burton Constable Rd Sb Prior to West Newton Rd	ERYC C	30	Map 6	Lecon Internal	1050 x 750 Y	Q-Fit	100	Radio 1's Big Weekend Public Car park	x4 Arrows to suit	ERYC C	36	



									_									
Map & Ref Point	Route	Sign Size	Fixing	X Height	Sign	Location	L/A	Ref		Map & Ref Point	Route	Sign Size	Fixing	X Hieght	Sign	Location	G.	UA
Мар 6	Lecon Internal	1050 x 750 Y	Q-Fit	100	Exit	x4 Arrows to suit	ERYC C	37										43
Map 6/7	Lecon Internal	1050 x 750 Y	Q-Fit	100	Radio 1's Big Weekend To Car park	x7 Arrows to suit	ERYC C	38										44
Мар 6/7	Lecon Internal	1050 x 750 Y	Q-Fit	100	Radio 1's Big Weekend Out of Car park	x7 Arrows to suit	ERYC C	39										45
Мар 8	No Park	1050 x 750 Y	Q-Fit	100	Radio 1's Big Weekend No Access to New Ellerby Old Ellerby Skirlaugh	Carlton Lane Post Junction with B1242	ERYC C	40										46
Мар 8	No Park	1050 x 750 Y	Q-Fit	100	Radio 1's Big Weekend No Access to New Ellerby Old Ellerby Skirlaugh	Tansterne Ln NB post junction with B1238	ERYC C	41										47
								42										48

