Radio 1 Big Weekend 2017 Burton Constable Hall

Saturday 27th - 28th May 2017

Transport Operational Plan

Version 1.1 02/05/2017

Prepared by SEP Ltd



Tracsis

Contents

Amendments From V1	1
SECTION 1 - Traffic Management Required	
1.1 - Road Closures	
1.2 - Access Routes for Residents	
1.3 - Route for vehicles without passes that arrive on site and re-routed to park and rides	
1.4 - One way route North to South up untill 14:00	
1.5 - One way Route South to North from 14:30	
2.1 - Main St Junction with Grange Rd	
2.2 - A165 Junction with Mullberry Ln	
2.3 - Lambwath Junction with Mullberry Ln	
2.4 - Ouhbrough Ln A165 Junction with Crab Tree Ln	
2.5 - Main Street Junction with Preston Rd	11
2.6 - Park Rd – Narrow road section prior to the caravan park	12
2.7. Carayan Park access road	12

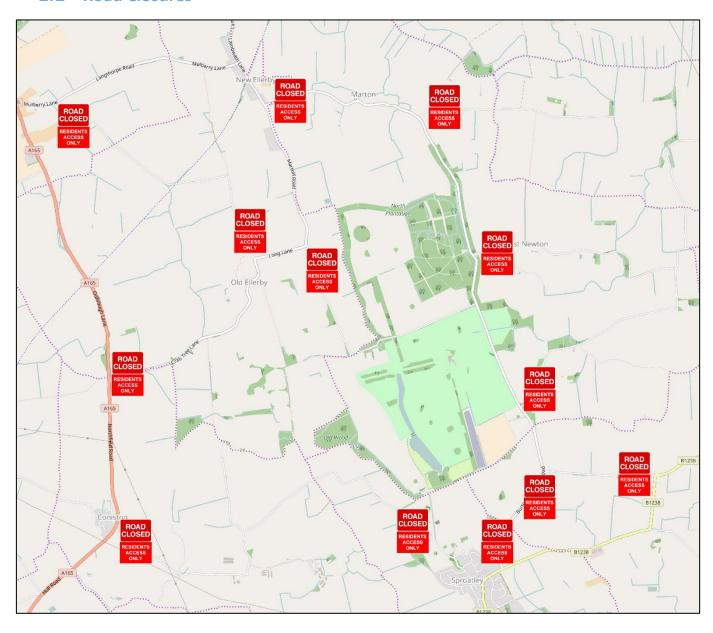
Amendments From V1

PAGE CHANGE

13	Additional control measure
14	Additional control measure
	Additional wording throughout the document

SECTION 1 - Traffic Management Required

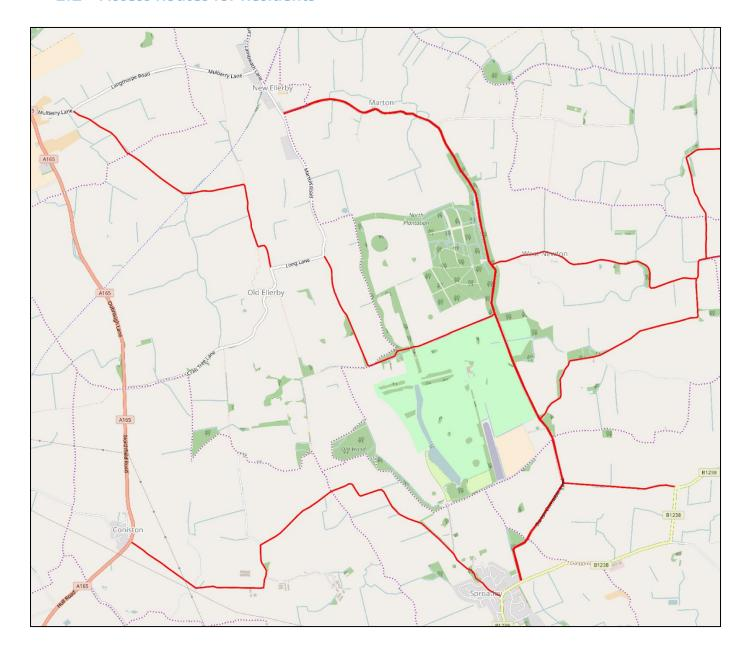
1.1 - Road Closures



Road Closures to be manned during operational hours. The closures are to be put in place to deter festival goes from trying to park close to the event as there is no onsite parking, and to allow residents to still be able to go about their normal routine, causing as little disruption as possible.

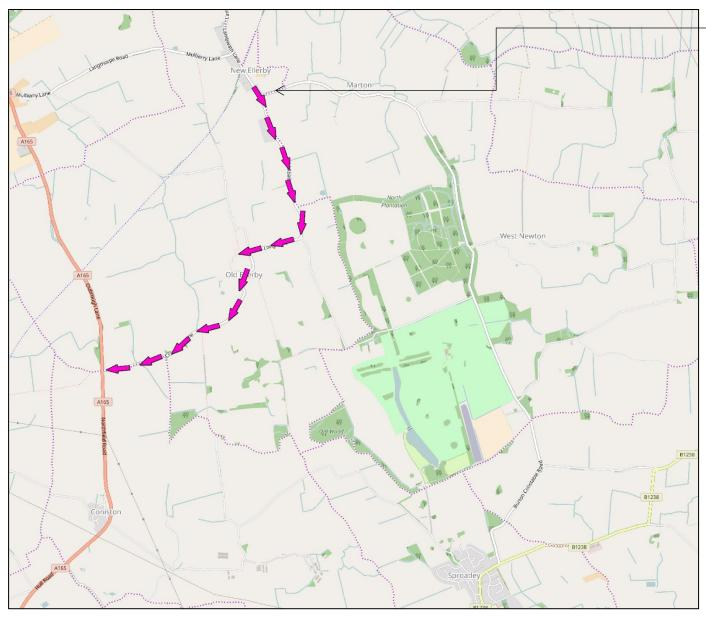
Staff to have detailed briefing on what vehicles are allowed through road closures and in what direction the traffic is flowing (only applicable on the one way, see page 6 & 7). Additionally they will all be briefed to direct any festival goes to the closest park and ride site.

1.2 - Access Routes for Residents



All resident access routes will be manned. Passes will be issued, but where no pass is shown a pragmatic approach will be taken as to whether or not to let a vehicle gain access, if the occupants of the vehicle are clearly not festival goers then they will be allowed.

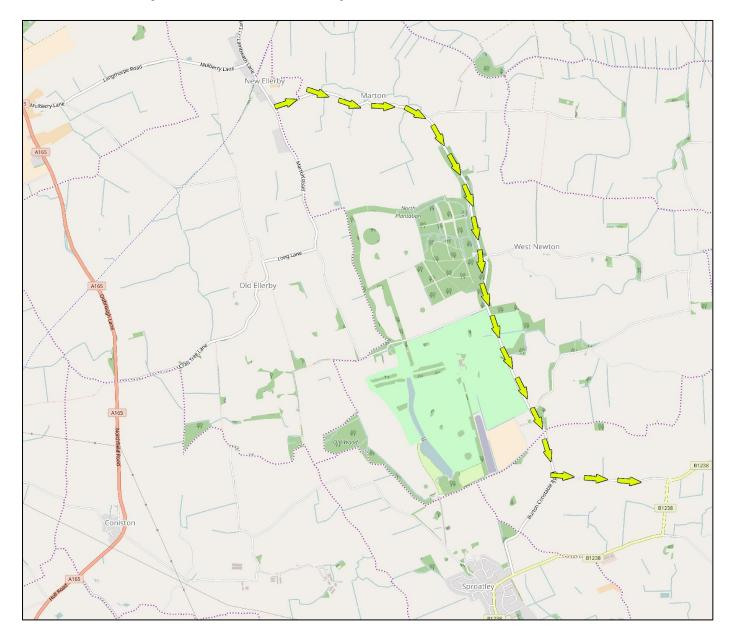
1.3 - Route for vehicles without passes that arrive on site and re-routed to park and rides



Vehicles that arrive who wish to park or drop off without the correct passes who arrive at the road closure here will be directed to follow the signed route to the closest park and ride.

Burton Constable Hall – Radio 1 Big Weekend 2017 Transport operational Plan V1.1

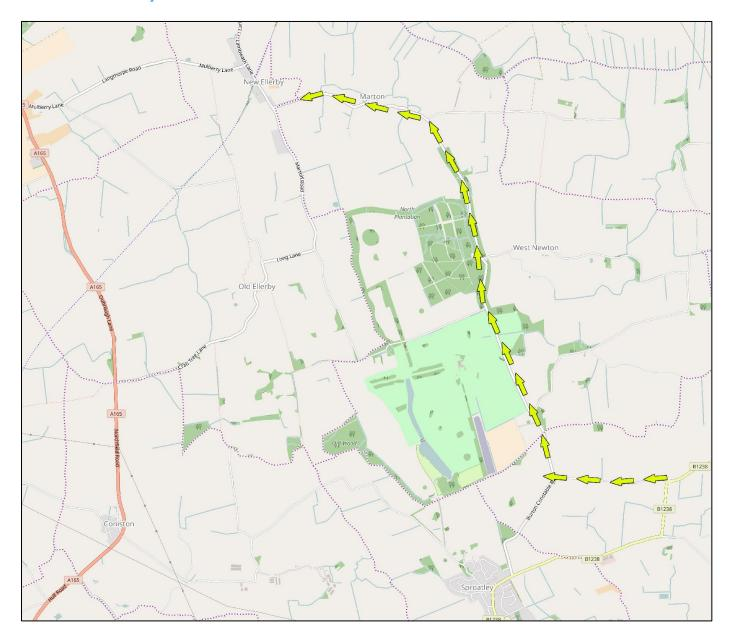
1.4 - One way route North to South up untill 14:00



The one way system is to allow vehicles, especially busses to have easier access to the drop of area along what is a narrow road.

During the day between 14:00 and 14:30 the one way system will be reversed to allow for a faster recycling of the buses during egress.

1.5 - One way Route South to North from 14:30

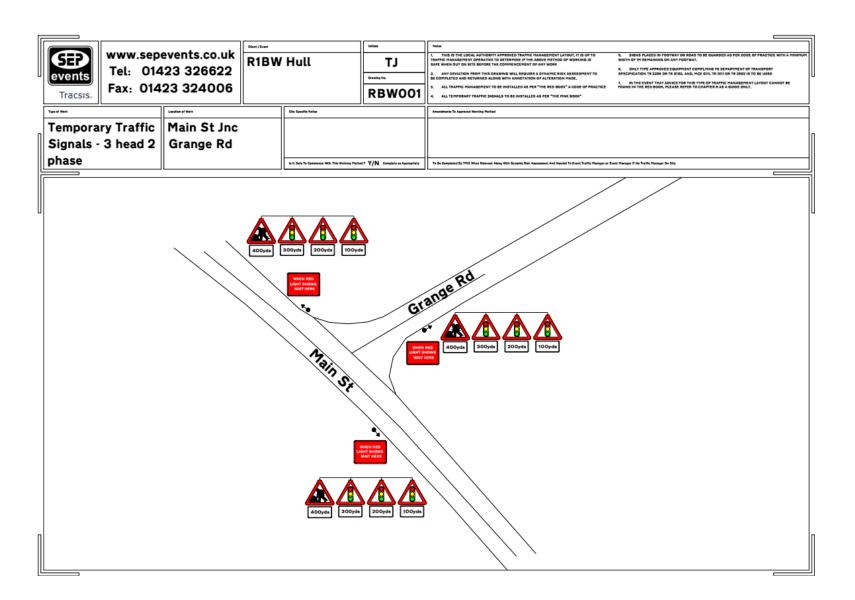


The one way system is to allow vehicles, especially busses to have easier access to the drop of area along what is a narrow road.

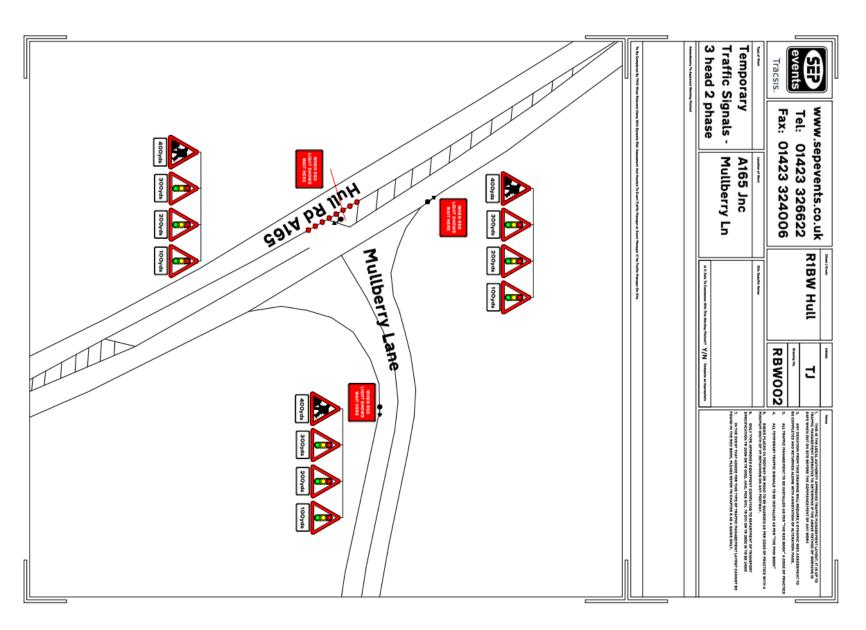
During the day between 14:00 and 14:30 the one way system will be reversed to allow for a faster recycling of the buses during egress.

SECTION 2 - <u>Junctions Requiring active traffic control due to increased volumes of traffic</u>

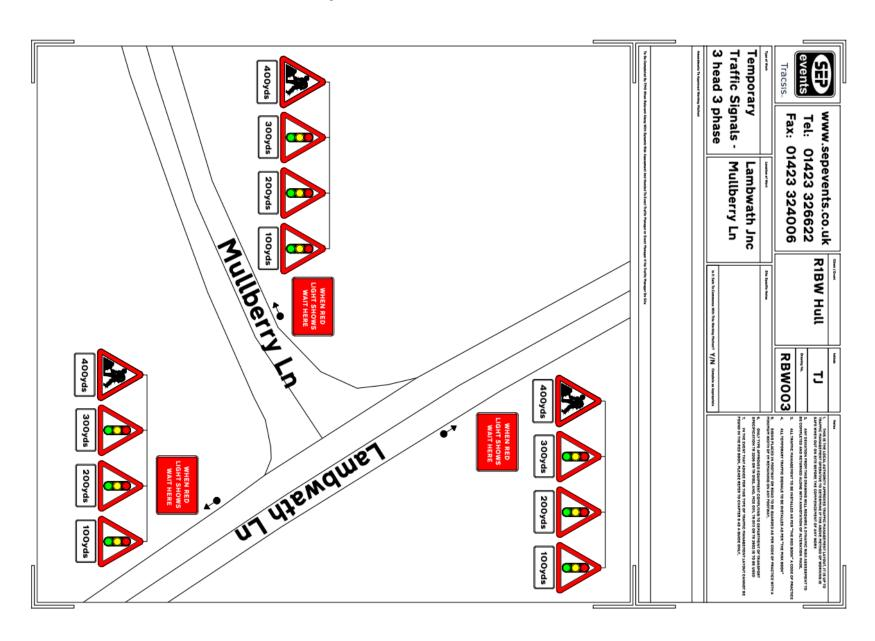
2.1 - Main St Junction with Grange Rd



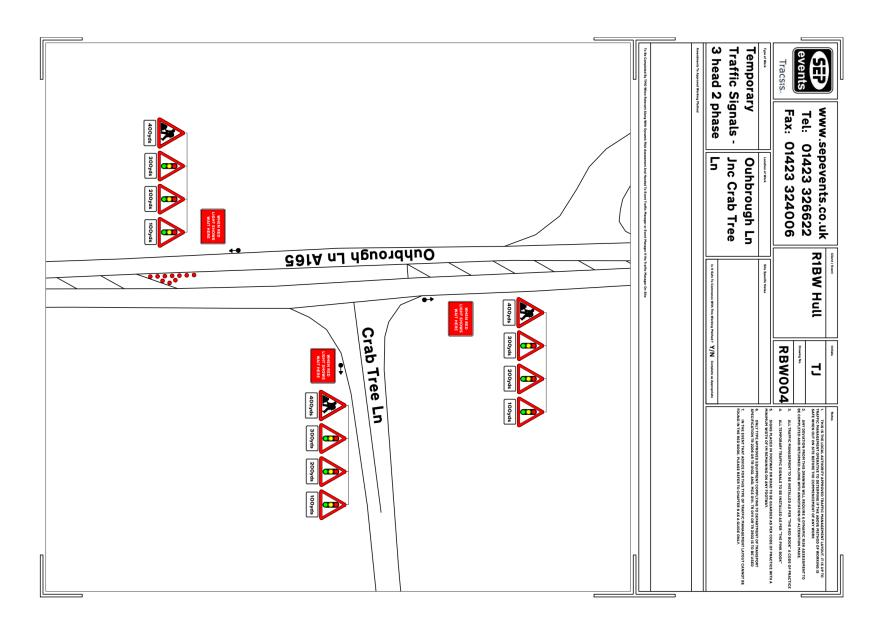
2.2 - A165 Junction with Mullberry Ln



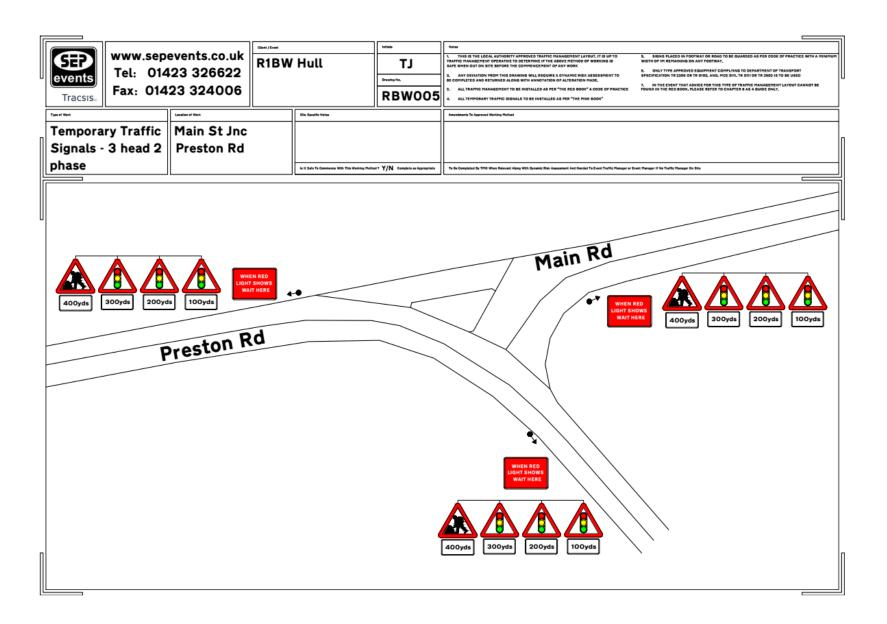
2.3 - Lambwath Junction with Mullberry Ln



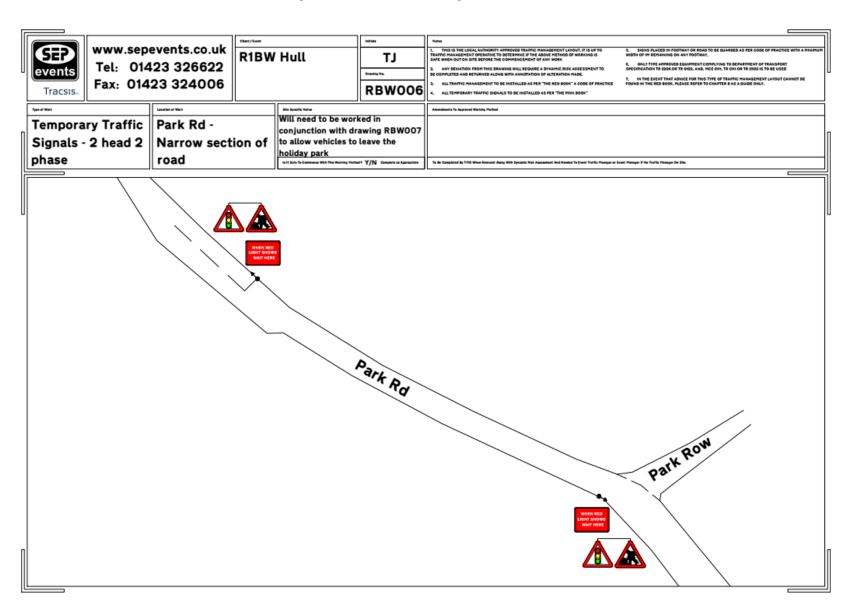
2.4 - Ouhbrough Ln A165 Junction with Crab Tree Ln



2.5 - Main Street Junction with Preston Rd



2.6 - Park Rd – Narrow road section prior to the caravan park



2.7 - Caravan Park access road

